10. 'Appropriate authority' means (a) in relation to a map or statement deposited or declaration lodged under section 31(6) of that Act, an appropriate council (as defined in section 31(7) of the Highways Act 1980); and (b) in relation to a statement and map deposited under section 15A(1) of the 2006 Act, a commons registration authority (defined in section 4 of the Commons Act 2006 and section 2 of the Commons Registration Act 1965). In practice, the appropriate council and commons registration authority will usually be the same body.

## PART A: Information relating to the applicant and land to which the application relates (all applicants must complete this Part)

- Name of appropriate authority to which the application is addressed: Lincolnshire County Council, County Offices, Newland, Lincoln, LN1 1YL
- 2. Name and full address (including postcode) of applicant:

Sir Richard Bruno Gregory Welby Bt c/o Strutt and Parker, 5 South View, Tinwell Road, Stamford, Lincolnshire, England, PE9 2JL

3. Status of applicant (tick relevant box or boxes):

I am

- (a) Ithe owner of the land(s) described in paragraph 4.
- (b) \_\_\_ making this application and the statements/declarations it contains on behalf of [insert name of owner] who is the owner of the land(s) described in paragraph 4 and in our capacity as [insert details].
- 4. Insert description of the land(s) to which the application relates (including full address and postcode):

Land comprised in and around the village of Denton, Grantham, Lincolnshire, NG32 1JX and land comprised in and around the village of Welby, Grantham, Lincolnshire, NG32 3LY

5. Ordnance Survey six-figure grid reference(s) of a point within the area of land(s) to which theapplication relates (if known):

E:485552, N:333961

E:486159, N:334099

E:487005, N:334023

E:485081, N:333111

E:485449, N:332559

E:485670, N:331978

E:486742, N:332322

E:486282, N:332961

E:486462, N:332874

E:486715, N:332733

E:486537, N:332700 E:486588, N:332512

E:487038, N:332771

E:487250, N:332968

E:487546, N:332768

E:487032, N:332491

E:487091, N:332308

E:487023, N:332230

E:497596, N:336807

E:498076, N:337617

E:497410, N:336302 E:496837, N:334914 E:497753, N:338687 E:498270, N:338663 E:497000, N:338798 E:497305, N:338281 E:497113, N:338361

6. This deposit comprises the following statements Part B

### PART B: Statement under section 31(6) of the Highways Act 1980

I, Sir Richard Bruno Gregory Welby Bt am the owner of the land described in paragraph 4 of Part A of this form and shown edged red on the maps accompanying this statement.

Ways shown in green on the accompanying maps are public bridleways. Ways shown in blue on the accompanying maps are public footpaths. Ways shown in black on the accompanying maps are permissive paths.

No other ways over the land shown edged red on the accompanying maps have been dedicated as highways.

### PART E: Additional information relevant to the application

#### None

### PART F: Statement of Truth (all applicants must complete this Part)

WARNING: If you dishonestly enter information or make a statement that you know is, or might be, untrue or misleading, and intend by doing so to make a gain for yourself or another person, or to cause loss or the risk of loss to another person, you may commit the offence of fraud under section 1 of the Fraud Act 2006, the maximum penalty for which is 10 years' imprisonment or an unlimited fine, or both.

I BELIEVE THAT THE FACTS AND MATTERS CONTAINED IN THIS FORM ARE TRUE

Signature (of the person making the statement of truth):

Print full name: Sir Richard Bruno Gregory Welby Bt

Date: 24th May 2023

You should keep a copy of the completed form

Data Protection Act 1998 - Fair Processing Notice

The purpose of this Fair Processing Notice is to inform you of the use that will be made of your personal data, as required by the Data Protection Act 1998.

The appropriate authority (see explanation of definition in above guidance notes) in England is the data controller in respect of any personal data that you provide when you complete this form.

The information that you provide will be used by the appropriate authority in its duties to process applications to deposit statements, maps and declarations under section 31(6) the Highways Act 1980 and statements under section 15A(1) of the Commons Act 2006. The information you provide will also be used by the appropriate authority in its duty to update the registers in which details of such deposits are recorded under the Dedicated Highways (Registers under Section 31A of the Highways Act 1980) (England) Regulations 2007 and the Commons (Registration of Town or Village Greens) and Dedicated Highways (Landowner Statements and Declarations) (England) Regulations 2013.

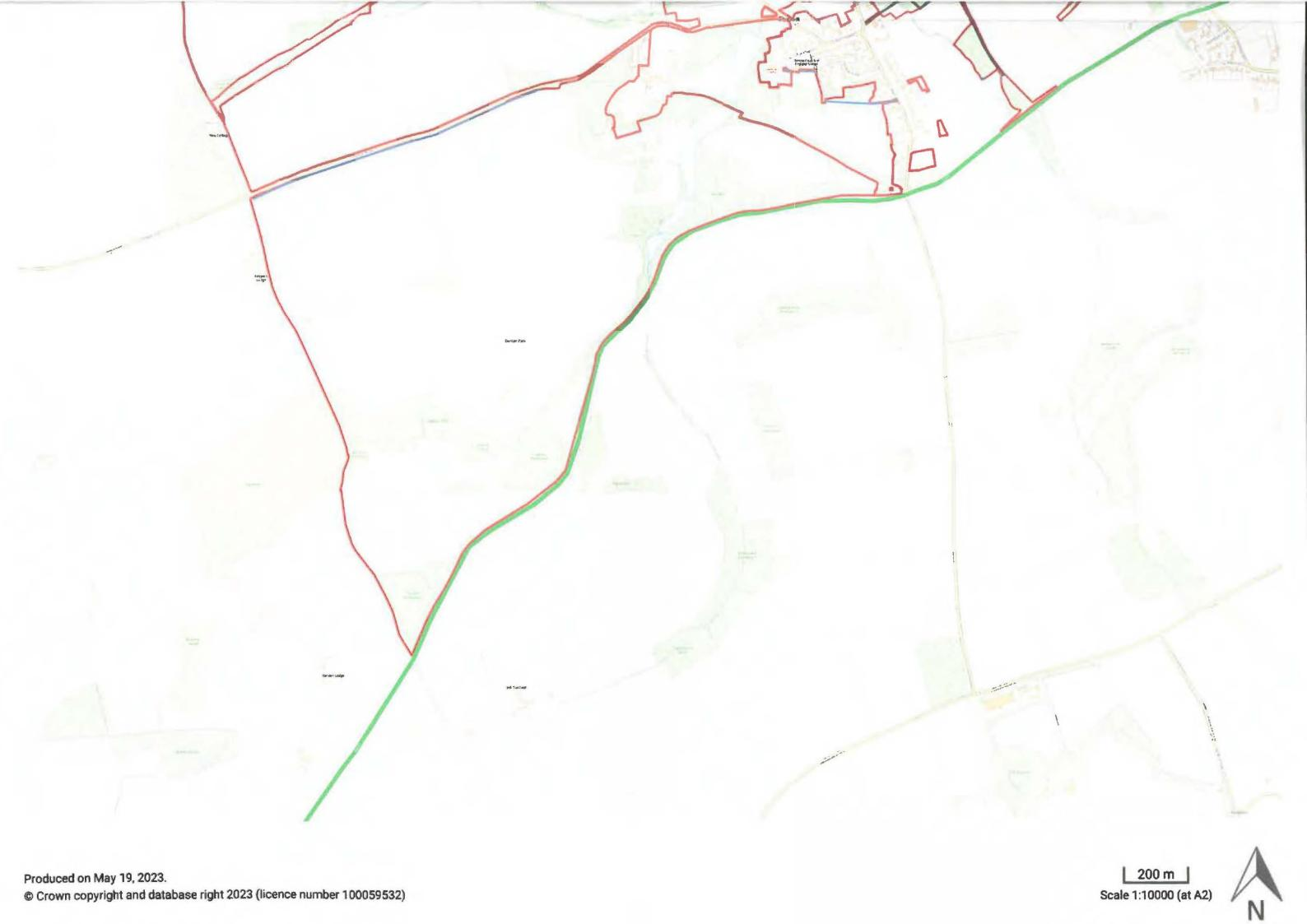
The appropriate authority is required by the legislation above to maintain a register which holds information provided in this form, which can be inspected online or in person by members of the public on request. It may also be required to release information, including personal data and commercial information, on request under the Environmental Information Regulations 2004 or the Freedom of Information Act 2000. However, the appropriate authority will not permit any unwarranted breach of confidentiality nor will they act in contravention of their obligations under the Data Protection Act 1998.



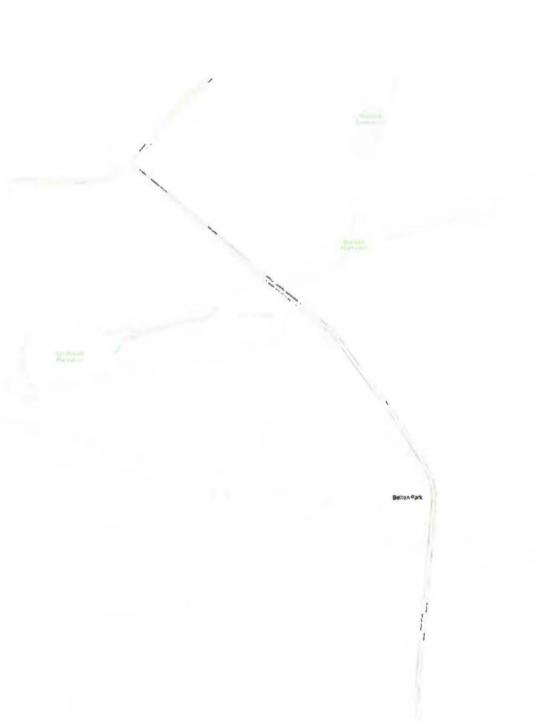
# Sir Bruno Welby - Land in and around Denton (S31)












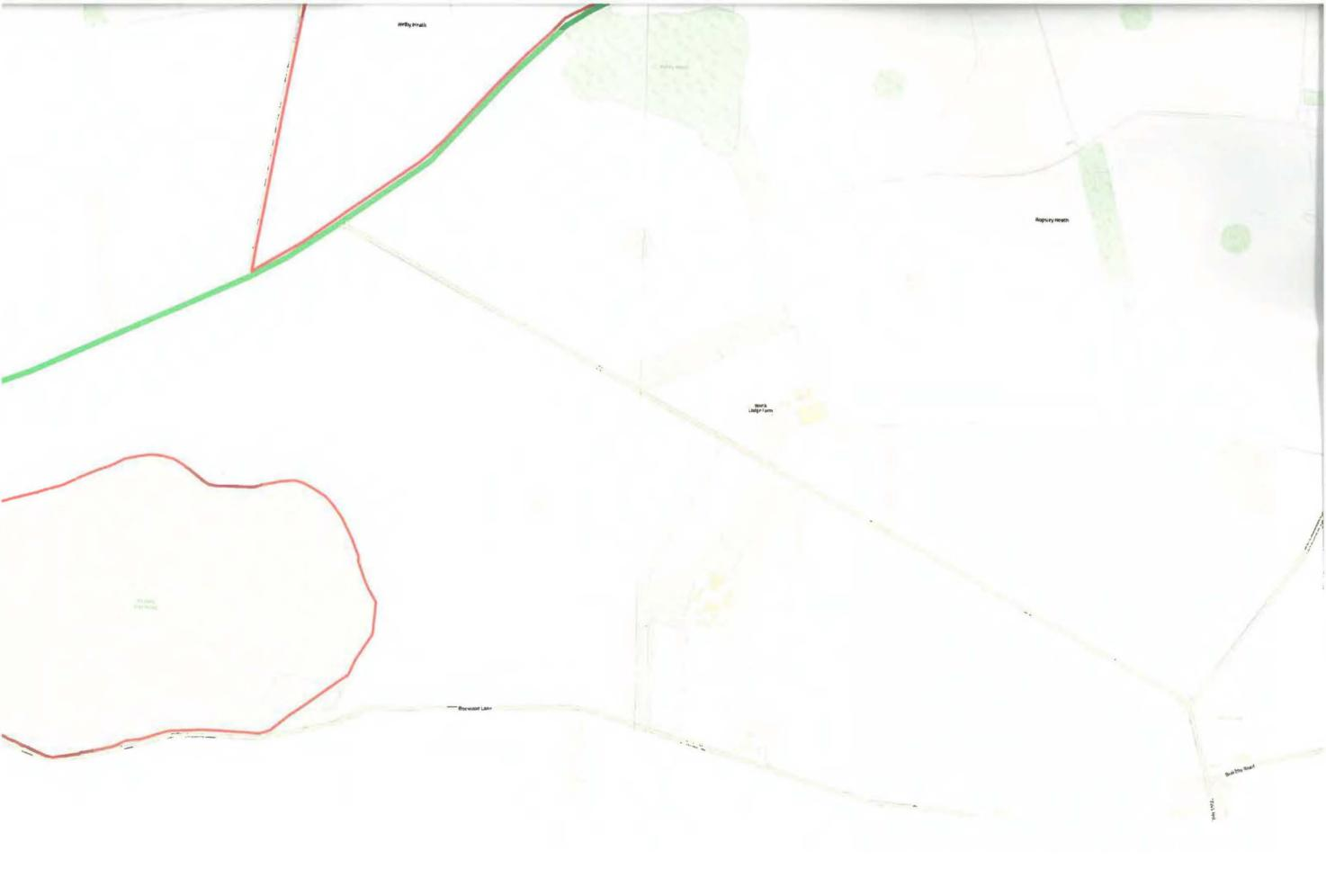





## Sir Bruno Welby - Land at Welby















10. 'Appropriate authority' means (a) in relation to a map or statement deposited or declaration lodged under section 31(6) of that Act, an appropriate council (as defined in section 31(7) of the Highways Act 1980); and (b) in relation to a statement and map deposited under section 15A(1) of the 2006 Act, a commons registration authority (defined in section 4 of the Commons Act 2006 and section 2 of the Commons Registration Act 1965). In practice, the appropriate council and commons registration authority will usually be the same body.

### PART A: Information relating to the applicant and land to which the application relates (all applicants must complete this Part)

- 1. Name of appropriate authority to which the application is addressed: Lincolnshire County Council, County Offices, Newland, Lincoln, LN1 1YL
- 2. Name and full address (including postcode) of applicant:

Sir Richard Bruno Gregory Welby Bt c/o Strutt and Parker, 5 South View, Tinwell Road, Stamford, Lincolnshire, England, PE9 2JL

3. Status of applicant (tick relevant box or boxes):

I am

- (a) the owner of the land(s) described in paragraph 4.
- (b) making this application and the statements/declarations it contains on behalf of [insert name of owner] who is the owner of the kind(s) described in paragraph 4 and in our capacity as [insert details].
- 4. Insert description of the land(s) to which the application relates (including full address and postcode);

Land comprised in and around the village of Denton, Grantham, Lincolnshire, NG32 1JX and land comprised in and around the village of Welby, Grantham, Lincolnshire, NG32 3LY

5. Ordnance Survey six-figure grid reference(s) of a point within the area of land(s) to which the application relates (if known):

6.

E:485552, N:333961

E:486159, N:334099

E:487005, N:334023

E:485081, N:333111

E:485449 , N :332559

E:485670, N:331978

E:486742 , N :332322 E:486282 , N :332961

E:486462, N:332874

E:486715, N:332733

E:486537, N:332700

E:486588, N:332512

E:487038, N:332771

E:487250, N:332968

E:487546, N:332768

E:487032, N:332491

E:487091, N:332308

E:487023, N:332230

E:497596, N:336807

E:498076, N:337617

	10 , N :330304				
E:49683	37, N:334914				
E:49773	53, N:338687				
	70 N:338663				
E:49700	00, N:338798				
E:49730	05, N:338281				
E:49711	13 , N :338361				
7. This d	eposit comprise	s the following de	clarations Part C	3	

1	PART C: Declarat	tion under secti	on 31(6) of	the Highway	s Act 1980
1. I, Sir Richa of this form a 2023	ard Bruno Gregory W and shown edged red o	elby Bt am the ow on the maps lodged	ner of the land I with Lincoln	d described in p ashire County C	aragraph 4 of Part A ouncil on 15th Jul
2. On the Gregory Well accompanied	by Bt deposited with by maps showing our	day of Lincolnshire Coun r property edged re	JULE ty Council, be d which stated	2023 eing the appropri I that:	I, Sir Richard Brune riate council, a statemen
the ways show	wn in green on those n wn in blue on those m wn in black on those r	aps had been dedic	eated as public	footpaths	
no other ways	s had been dedicated a	as highways over f	he property e	lged red.	
3. Paragraph	deleted				
256V A7					
4					*
above since the present time I	nal ways have been do he statement dated 21 I, Sir Richard Bruno C over the property.	th may 2	773 ref	erred to in parag	ferenced in paragraph 1 graph 2 above and at the graph more public

## PART E: Additional information relevant to the application (insert any additional information relevant to the application)

### PART F: Statement of Truth (all applicants must complete this Part)

WARNING: If you dishonestly enter information or make a statement that you know is, or might be, untrue or misleading, and intend by doing so to make a gain for yourself or another person, or to cause loss or the risk of loss to another person, you may commit the offence of fraud under section 1 of the Fraud Act 2006, the maximum penalty for which is 10 years' imprisonment or an unlimited fine, or both.

I BELIEVE THAT THE FACTS AND MATTERS CONTAINED IN THIS FORM ARE TRUE

Signature (of the person making the statement of truth):

Print full name: Sir Richard Bruno Gregory Welby Bt

Date:

You should keep a copy of the completed form

Data Protection Act 1998 - Fair Processing Notice

The purpose of this Fair Processing Notice is to inform you of the use that will be made of your personal data, as required by the Data Protection Act 1998.

The appropriate authority (see explanation of definition in above guidance notes) in England is the data controller in respect of any personal data that you provide when you complete this form.

The information that you provide will be used by the appropriate authority in its duties to process applications to deposit statements, maps and declarations under section 31(6) the Highways Act 1980 and statements under section 15A(1) of the Commons Act 2006. The information you provide will also be used by the appropriate authority in its duty to update the registers in which details of such deposits are recorded under the Dedicated Highways (Registers under Section 31A of the Highways Act 1980) (England) Regulations 2007 and the Commons (Registration of Town or Village Greens) and Dedicated Highways (Landowner Statements and Declarations) (England) Regulations 2013.

The appropriate authority is required by the legislation above to maintain a register which holds information provided in this form, which can be inspected online or in person by members of the public on request. It may also be required to release information, including personal data and commercial information, on request under the Environmental Information Regulations 2004 or the Freedom of Information Act 2000. However, the appropriate authority will not permit any unwarranted breach of confidentiality nor will they act in contravention of their obligations under the Data Protection Act 1998.