10. 'Appropriate authority' means (a) in relation to a map or statement deposited or declaration lodged under section 31(6) of that Act, an appropriate council (as defined in section 31(7) of the Highways Act 1980); and (b) in relation to a statement and map deposited under section 15A(1) of the 2006 Act, a commons registration authority (defined in section 4 of the Commons Act 2006 and section 2 of the Commons Registration Act 1965). In practice, the appropriate council and commons registration authority will usually be the same body.

auntority with distance of the Same oddy.
PART A: Information relating to the applicant and land to which the application relates (all applicants must complete this Part)
1. Name of appropriate authority to which the application is addressed: Lincolnshire County Council
2. Name and full address (including postcode) of applicant: Jonathan Mark Wilkinson and Janet Elizabeth Wilkinson of The Hall, Norton Disney, Lincoln LN6 9JP
3. Status of applicant (tick relevant box or boxes):
I am (a) the owner of the land(s) described in paragraph 4. (b) making this application and the statements/declarations it contains on behalf of
4. Insert description of the land(s) to which the application relates (including full address and postcode):
The Hall, Norton Disney, Lincoln LN6 9JP
5. Ordnance Survey six-figure grid reference(s) of a point within the area of land(s) to which the application relates (if known): SK 873 603
6. This deposit comprises the following statement(s) and/or declarations (delete Parts B, C, or D where not applicable): Part B and Part D

PART B: Statement under section 31(6) of the Highways Act 1980

I am the legal owner of the land described in paragraph 4 of Part A of this form and shown edged red on the map accompanying this statement.

No ways over the land shown edged red on the accompanying map have been dedicated as highways.

PART D: Statement under section 15A(1) of the Commons Act 2006

I am the owner of the land described in paragraph 4 of Part A of this form and shown edged red on the map accompanying this statement. I wish to bring to an end any period during which persons may have indulged as of right in lawful sports and pastimes on the whole or any part of the land shown edged red on the accompanying map.

PART E: Additional information relevant to the application (insert any additional information relevant to the application)

PART F: Statement of Truth (all applicants must complete this Part)

WARNING: If you dishonestly enter information or make a statement that you know is, or might be, untrue or misleading, and intend by doing so to make a gain for yourself or another person, or to cause loss or the risk of loss to another person, you may commit the offence of fraud under section 1 of the Fraud Act 2006, the maximum penalty for which is 10 years' imprisonment or an unlimited fine, or both.

I BELIEVE THAT THE FACTS AND MATTERS CONT

RE TRUE

Signature (of the person making the statement of truth):

Print full name: Jonathan Mark Wilkinson

MARK NIKINSON

24.12.2022. Date:

Signature (of the person making the statement of truth):

Print full name: Janet Elizabeth Wilkinson FANET ELIZABETH WILKINGON

24.12. 2022 Date:

You should keep a copy of the completed form

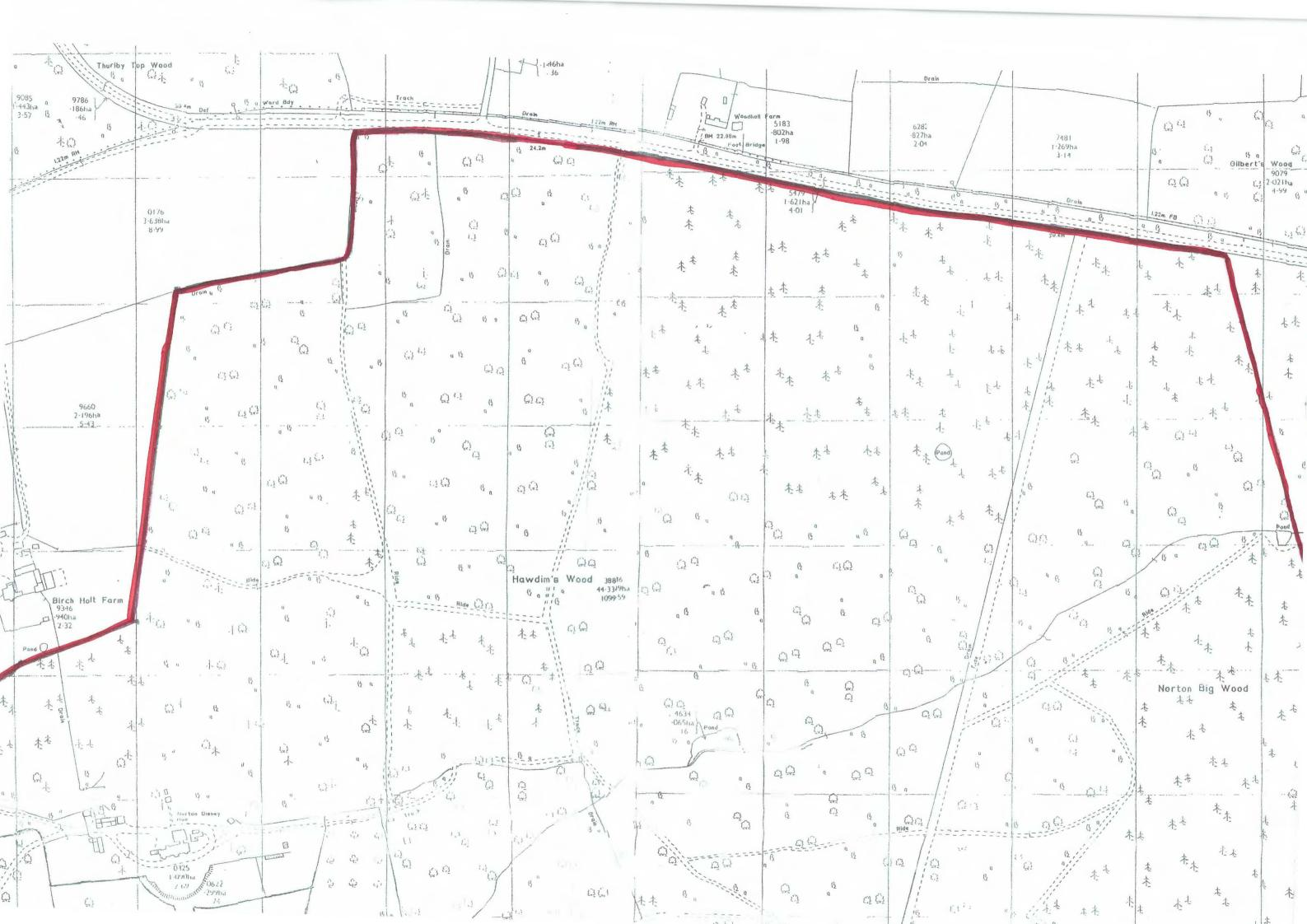
Data Protection Act 1998 - Fair Processing Notice

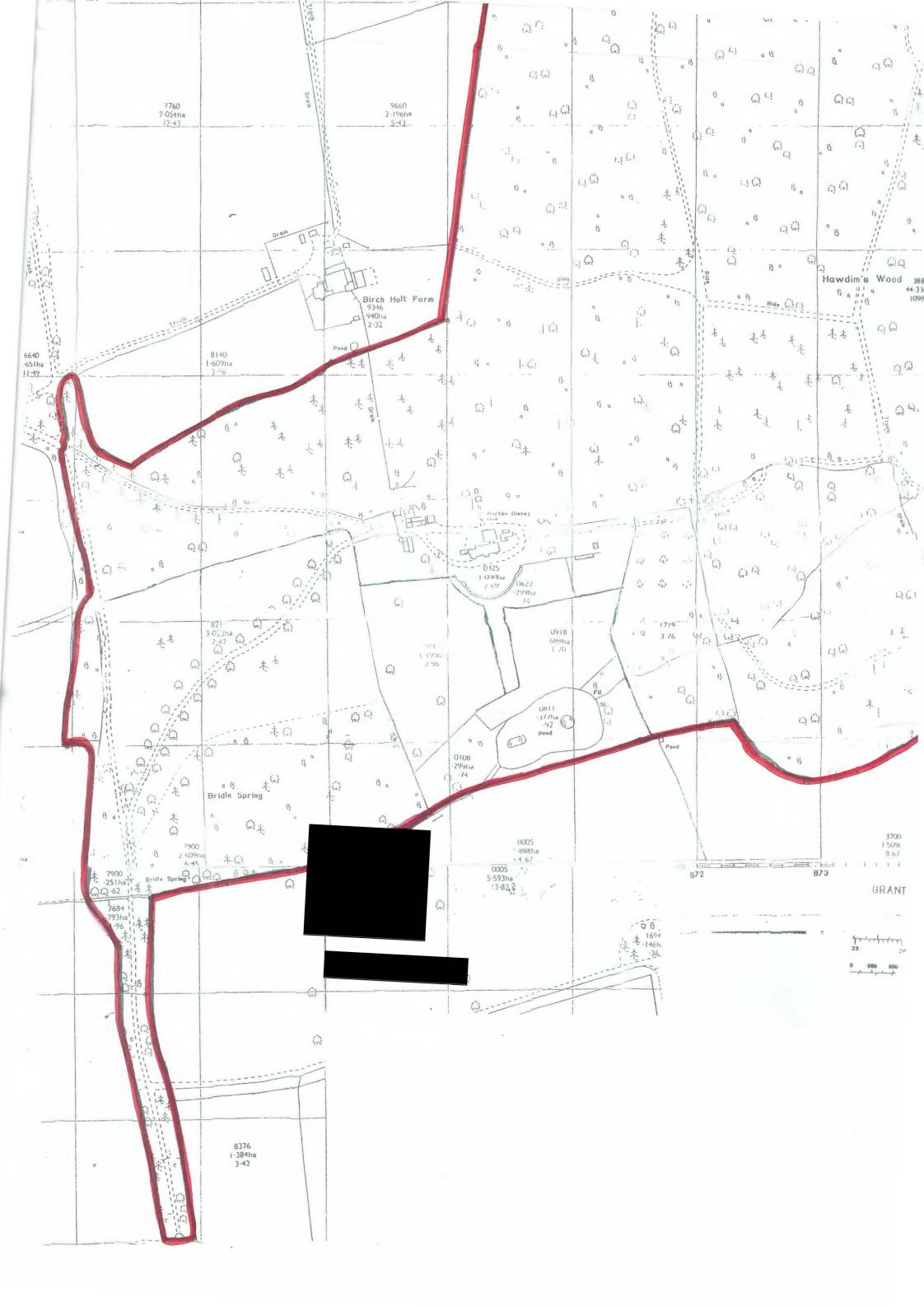
The purpose of this Fair Processing Notice is to inform you of the use that will be made of your personal data, as required by the Data Protection Act 1998.

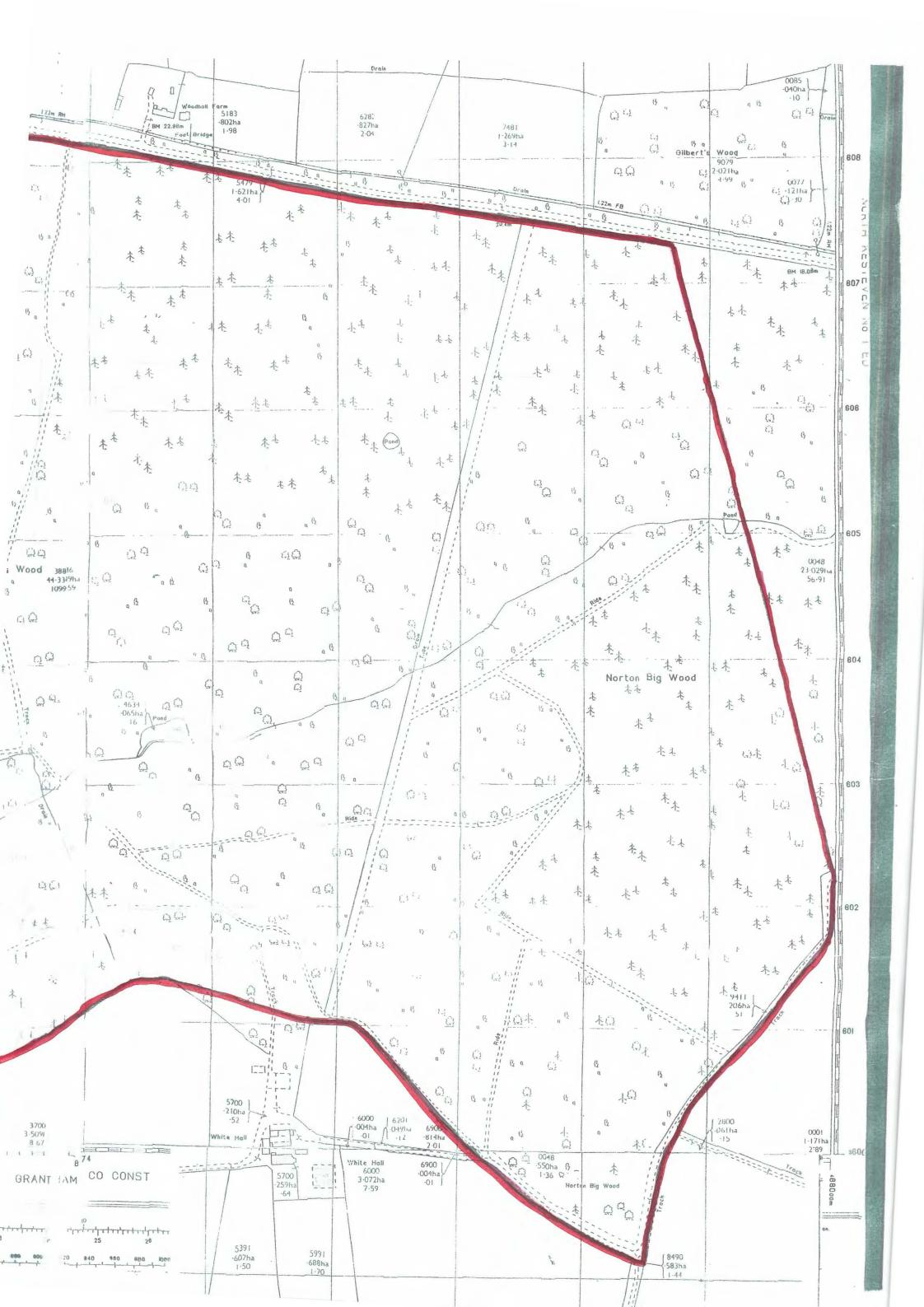
The appropriate authority (see explanation of definition in above guidance notes) in England is the data controller in respect of any personal data that you provide when you complete this form.

The information that you provide will be used by the appropriate authority in its duties to process applications to deposit statements, maps and declarations under section 31(6) the Highways Act 1980 and statements under section 15A(1) of the Commons Act 2006. The information you provide will also be used by the appropriate authority in its duty to update the registers in which details of such deposits are recorded under the Dedicated Highways (Registers under Section 31A of the Highways Act 1980) (England) Regulations 2007 and the Commons (Registration of Town or Village Greens) and Dedicated Highways (Landowner Statements and Declarations) (England) Regulations 2013.

The appropriate authority is required by the legislation above to maintain a register which holds information provided in this form, which can be inspected online or in person by members of the public on request. It may also be required to release information, including personal data and commercial information, on request under the Environmental Information Regulations 2004 or the Freedom of Information Act 2000. However, the appropriate authority will not permit any unwarranted breach of confidentiality nor will they act in contravention of their obligations under the Data Protection Act 1998.







10. 'Appropriate authority' means (a) in relation to a map or statement deposited or declaration lodged under section 31(6) of that Act, an appropriate council (as defined in section 31(7) of the Highways Act 1980); and (b) in relation to a statement and map deposited under section 15A(1) of the 2006 Act, a commons registration authority (defined in section 4 of the Commons Act 2006 and section 2 of the Commons Registration Act 1965). In practice, the appropriate council and commons registration authority will usually be the same body.

PART A: Information relating to the applicant and land to which the application relates (all applicants must complete this Part)
1. Name of appropriate authority to which the application is addressed: Lincolnshire County Council
2. Name and full address (including postcode) of applicant: Jonathan Mark Wilkinson and Janet Elizabeth Wilkinson of The Hall, Norton Disney, Lincoln LN6 9JP
3. Status of applicant (tick relevant box or boxes):
I am (a) the owner of the land(s) described in paragraph 4. (b) making this application and the statements/declarations it contains on behalf of
4. Insert description of the land(s) to which the application relates (including full address and postcode): The Hall, Norton Disney, Lincoln LN6 9JP
5. Ordnance Survey six-figure grid reference(s) of a point within the area of land(s) to which the application relates (if known): SK 873 603
6. This deposit comprises the following statement(s) and/or declarations (de' auts B, C, or D where not applicable): Part C

PART C: Declaration under section 31(6) of the Highways Act 1980

- 1. I am the owner of the land described in paragraph 4 of Part A of this form and shown edged red on the map lodged with Lincolnshire County Council on 20 January 2023.
- 2. On the 20 January 2023 I deposited with Lincolnshire County Council, being the appropriate council, a statement accompanied by a map showing my property shown edged red on the plan which stated that:
- 'No ways over the land shown edged red on the accompanying map have been dedicated as highways'.
- 3. No additional ways have been dedicated over the land edged red on the map referenced in paragraph 1 above since the statement dated 24 December 2022 referred to in paragraph 2 above and at the present time I have no intention of dedicating any more public rights of way over my property.

PART E: Additional information relevant to the application (insert any additional information relevant to the application)

PART F: Statement of Truth (all applicants must complete this Part)

WARNING: If you dishonestly enter information or make a statement that you know is, or might be, untrue or misleading, and intend by doing so to make a gain for yourself or another person, or to cause loss or the risk of loss to another person, you may commit the offence of fraud under section 1 of the Fraud Act 2006, the maximum penalty for which is 10 years' imprisonment or an unlimited fine, or both.

I BELIEVE THAT THE FACTS AND MATTERS CONTAINED IN THIS FORM ARE TRUE

Signature (of the person making the statement of truth):

Print full name: Jonathan Mark Wilkinson

Date: 05.02.2023

Signature (of the person making the statement of truth):

Print full name: Janet Elizabeth Wilkinson

Date: 5.2.23

You should keep a copy of the completed form

Data Protection Act 1998 - Fair Processing Notice

The purpose of this Fair Processing Notice is to inform you of the use that will be made of your personal data, as required by the Data Protection Act 1998.

The appropriate authority (see explanation of definition in above guidance notes) in England is the data controller in respect of any personal data that you provide when you complete this form.

The information that you provide will be used by the appropriate authority in its duties to process applications to deposit statements, maps and declarations under section 31(6) the Highways Act 1980 and statements under section 15A(1) of the Commons Act 2006. The information you provide will also be used by the appropriate authority in its duty to update the registers in which details of such deposits are recorded under the Dedicated Highways (Registers under Section 31A of the Highways Act 1980) (England) Regulations 2007 and the Commons (Registration of Town or Village Greens) and Dedicated Highways (Landowner Statements and Declarations) (England) Regulations 2013.

The appropriate authority is required by the legislation above to maintain a register which holds information provided in this form, which can be inspected online or in person by members of the public on request. It may also be required to release information, including personal data and commercial information, on request under the Environmental Information Regulations 2004 or the Freedom of Information Act 2000. However, the appropriate authority will not permit any unwarranted breach of confidentiality nor will they act in contravention of their obligations under the Data Protection Act 1998.