Application Form

Form CA16

Application Form for deposits under section 31(6) of the Highways Act 1980 and section 15A(1) of the Commons Act 2006

PART A: Information relating to the applicant and land to which the application relates (all applicants must complete this Part)

1. Name of appropriate authority to which the application is addressed:

Lincolnshire County Council

2. Name and full address (including postcode) of applicant:

Stephen Myers, Birch Holt Farm, Burton, Lincoln, LN1 2RD

3. Status of applicant (tick relevant box or boxes):

I am

- (a) [] the owner of the land(s) described in paragraph 4.
- (b) [x] making this application and the statements/declarations it contains on behalf of Burton Cliff Farm Partnership who is the owner of the land(s) described in paragraph 4 and in my capacity as a partner.
- 4. Insert description of the land(s) to which the application relates (including full address and postcode):

The freehold property as shown edged in Red on the attached map which is known as Burton Cliff farm with it being separated by middle street in the parish of Burton by Lincoln is run by Burton Cliff Farm Partnership with partners being Frederick and Stephen Myers.

5. Ordnance Survey six-figure grid reference(s) of a point within the area of land(s) to which the application relates (if known):

SK963753 for the land east of middle street. SK952751 for the land west of middle street

6. This deposit comprises the following statement(s) and/or declarations (delete Parts B, C, or D where not applicable):

PART B: Statement under section 31(6) of the Highways Act 1980

Frederick Myers and Stephen Myers are the partners in Burton Farm Partnership which the owner of the land described in paragraph 4 of Part A of this form and shown edged in red on the map accompanying this statement.

Ways shown Orange on the accompanying map are public bridleways. Ways shown Green on the accompanying map are public footpaths.

No other ways over the land shown on the accompanying map have been dedicated as highways.

PART F: Statement of Truth (all applicants must complete this Part)

WARNING: If you dishonestly enter information or make a statement that you know is, or might be, untrue or misleading, and intend by doing so to make a gain for yourself or another person, or to cause loss or the risk of loss to another person, you may commit the offence of fraud under section 1 of the Fraud Act 2006, the maximum penalty for which is 10 years' imprisonment or an unlimited fine, or both.

I BELIEVE THAT THE FACTS AND MATTERS CONTAINED IN THIS FORM ARE TRUE

Signature (of the person making the statement of truth):

Print full name: STEPHEN MYERS

Date: 18 January 2021

You should keep a copy of the completed form

Data Protection Act 1998 - Fair Processing Notice

The purpose of this Fair Processing Notice is to inform you of the use that will be made of your personal data, as required by the Data Protection Act 1998.

The appropriate authority (see explanation of definition in above guidance notes) in England is the data controller in respect of any personal data that you provide when you complete this form.

The information that you provide will be used by the appropriate authority in its duties to process applications to deposit statements, maps and declarations under section 31(6) the Highways Act 1980 and statements under section 15A(1) of the Commons Act 2006. The information you provide will also be used by the appropriate authority in its duty to update the registers in which details of such deposits are recorded under the Dedicated Highways (Registers under Section 31A of the Highways Act 1980) (England) Regulations 2007 and the Commons (Registration of Town or Village Greens) and Dedicated Highways (Landowner Statements and Declarations) (England) Regulations 2013.

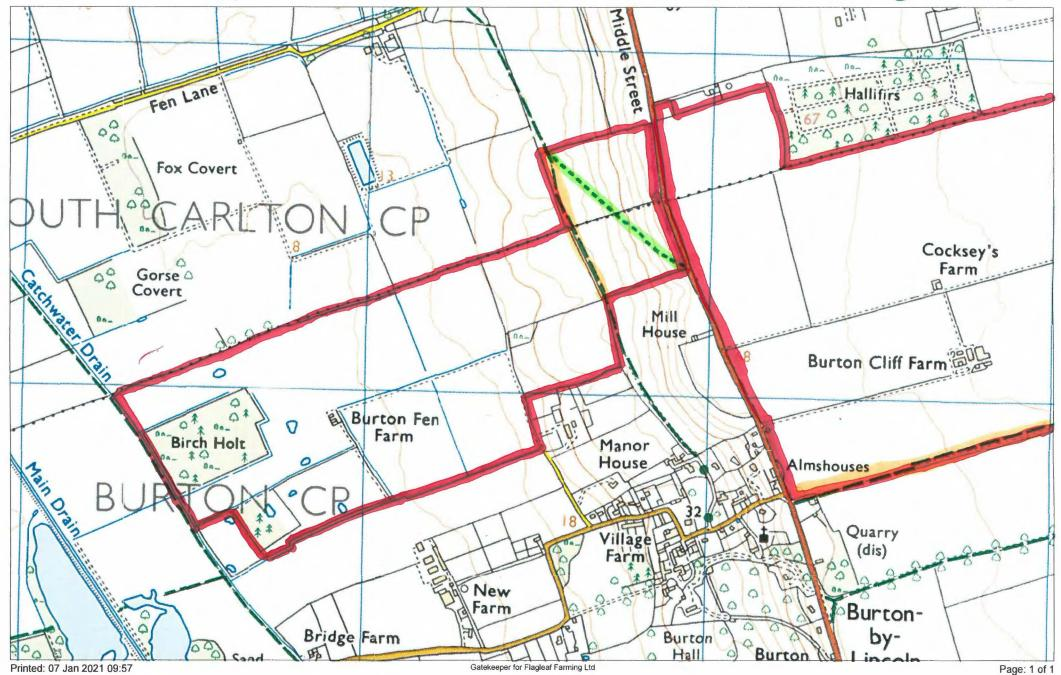
The appropriate authority is required by the legislation above to maintain a register which holds information provided in this form, which can be inspected online or in person by members of the public on request. It may also be required to release information, including personal data and commercial information, on request under the Environmental Information Regulations 2004 or the Freedom of Information Act 2000. However, the appropriate authority will not permit any unwarranted breach of confidentiality nor will they act in contravention of their obligations under the Data Protection Act 1998.

Lincolnshire County Council

2 4 JAN 2021

Lancaster House

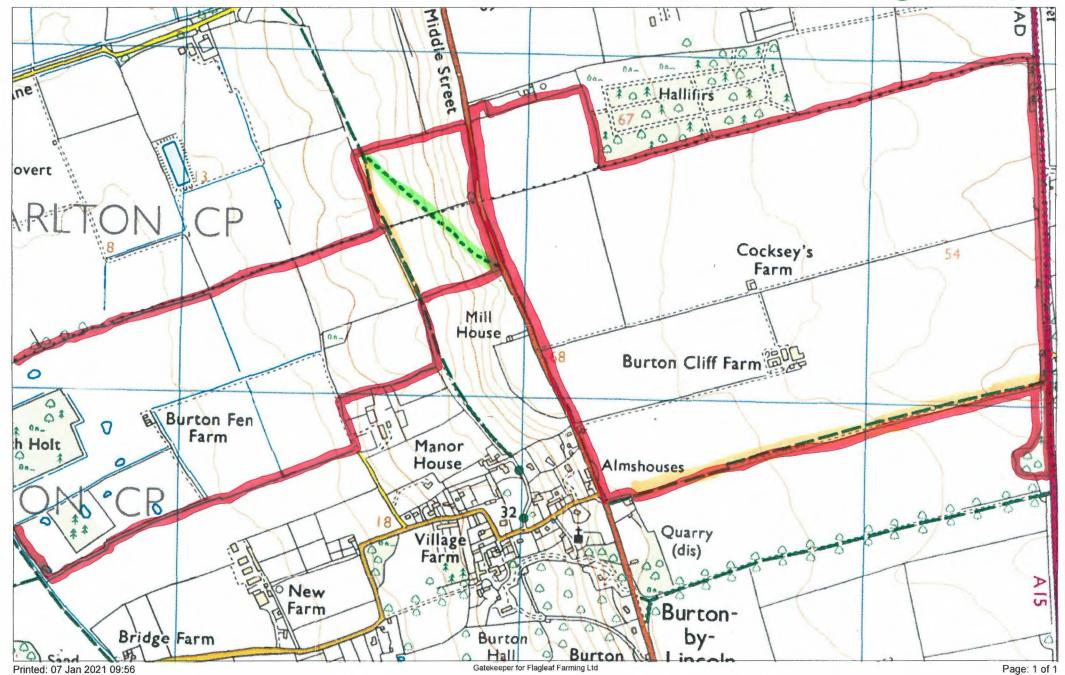
Tel: E-Mail: gatekeeper



Flagleaf Farming Ltd

Jim Beeden
Tel: E-Mail:

Jim Beeden
Tel: E-Mail: gatekeeper



Application Form

Form CA16

Application Form for deposits under section 31(6) of the Highways Act 1980 and section 15A(1) of the Commons Act 2006

PART A: Information relating to the applicant and land to which the application relates (all applicants must complete this Part)

1. Name of appropriate authority to which the application is addressed:

Lincolnshire County Council

2. Name and full address (including postcode) of applicant:

Stephen G Myers, Birch Holt Farm, Burton, Lincoln, LN1 2RD

3. Status of applicant (tick relevant box or boxes):

I am

- (a) [] the owner of the land(s) described in paragraph 4.
- (b) [x] making this application and the statements/declarations it contains on behalf of Burton Cliff Farm Partnership who is the owner of the land(s) described in paragraph 4 and in my capacity as a partner.
- 4. Insert description of the land(s) to which the application relates (including full address and postcode):

The freehold property as shown edged in Red on the attached map which is known as Burton Cliff farm with it being separated by middle street in the parish of Burton by Lincoln is run by Burton Cliff Farm Partnership.

5. Ordnance Survey six-figure grid reference(s) of a point within the area of land(s) to which the application relates (if known):

SK963753 for the land east of middle street. SK952751 for the land west of middle street

6. This deposit comprises the following statement(s) and/or declarations (delete Parts B, C, or D where not applicable):

PART C: Declaration under section 31(6) of the Highways Act 1980

- 1. The owner of the land described in paragraph 4 of Part A of this form and shown edged in red on the map accompanying this declaration/lodged with Lincolnshire County Council on 24th January 2021.
- 2. On the 24th day of January 2021 I deposited with Lincolnshire County Council, being the appropriate council, a statement accompanied by a map showing Burton Cliff Farm Partnership property edged in red which stated that:

Ways shown Orange on the accompanying map are public bridleways.

Ways shown Green on the accompanying map are public footpaths.

4. No additional ways have been dedicated over the land edged red on the map accompanying this declaration/referenced in paragraph 1 above since the statement dated 18th January 2021 referred to in paragraph 2 and at the present time I have no intention of dedicating any more public rights of way over the property.

PART F: Statement of Truth (all applicants must complete this Part)

WARNING: If you dishonestly enter information or make a statement that you know is, or might be, untrue or misleading, and intend by doing so to make a gain for yourself or another person, or to cause loss or the risk of loss to another person, you may commit the offence of fraud under section 1 of the Fraud Act 2006, the maximum penalty for which is 10 years' imprisonment or an unlimited fine, or both.

I BELIEVE THAT THE FACTS AND MATTERS CONTAINED IN THIS FORM ARE TRUE

Signature (of the person making the statement of truth):

Print full name: STEPHEN MYERS

Date: 15 - 2 - 21

You should keep a copy of the completed form

Data Protection Act 1998 - Fair Processing Notice

The purpose of this Fair Processing Notice is to inform you of the use that will be made of your personal data, as required by the Data Protection Act 1998.

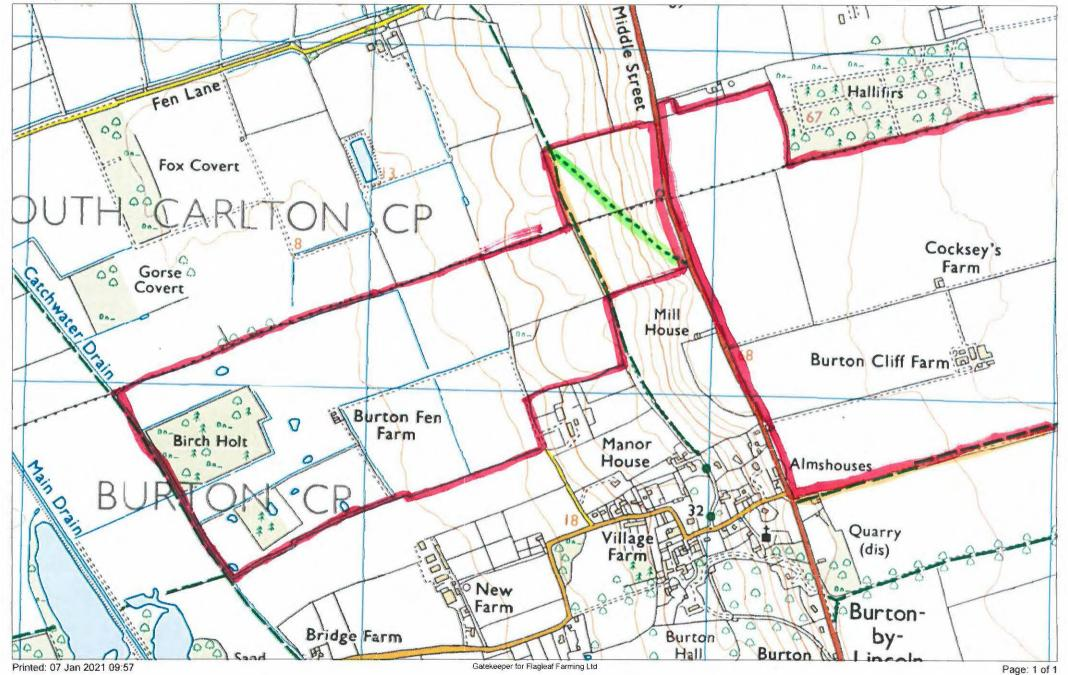
The appropriate authority (see explanation of definition in above guidance notes) in England is the data controller in respect of any personal data that you provide when you complete this form.

The information that you provide will be used by the appropriate authority in its duties to process applications to deposit statements, maps and declarations under section 31(6) the Highways Act 1980 and statements under section 15A(1) of the Commons Act 2006. The information you provide will also be used by the appropriate authority in its duty to update the registers in which details of such deposits are recorded under the Dedicated Highways (Registers under Section 31A of the Highways Act 1980) (England) Regulations 2007 and the Commons (Registration of Town or Village Greens) and Dedicated Highways (Landowner Statements and Declarations) (England) Regulations 2013.

The appropriate authority is required by the legislation above to maintain a register which holds information provided in this form, which can be inspected online or in person by members of the public on request. It may also be required to release information, including personal data and commercial information, on request under the Euvironmental Information Regulations 2004 or the Freedom of Information Act 2000. However, the appropriate authority will not permit any unwarranted breach of confidentiality nor will they act in contravention of their obligations under the Data Protection Act 1998.

Flagleaf Farming Ltd
Jim Beeden
Tel: E-Mail:

Tel: E-Mail: gatekeeper



Flagleaf Farming Ltd

Jim Beeden
Tel: E-Mail: gatekeepel

