



APPLICATION FOR A MODIFICATION ORDER

WILDLIFE AND COUNTRYSIDE ACT 1981 DEFINITIVE MAP MODIFICATION ORDERS

(This form to be completed by the applicant and returned to Lincolnshire County Council)

**To: Definitive Map Officer, Countryside Services - Environment & Economy,
Lincolnshire County Council, Unit 7, Witham Park House, Waterside South, Lincoln, LN5 7JN**

APPLICATION

X/We GREAT GONERBY PARISH COUNCIL
of 46 CLIFFE RD GRANTHAM Postcode LN31 5HS
hereby apply for an order under Section 53 of the Wildlife and Countryside Act, 1981, to modify the
Definitive Map and Statement for the area by:
**(Delete any of the following sections which do not apply)*

~~*Deleting the footpath / bridleway / restricted byway/byway open to all traffic (delete as appropriate)-~~
From..... To.....
Parish of GRANTHAM Parish of GRANTHAM

OR

~~*Adding the footpath / bridleway / restricted byway/byway open to all traffic (delete as appropriate)~~
From GREAT GONERBY FOOTPATH 4 To GREAT GONERBY FOOTPATH 8
Parish of GRANTHAM Parish of GRANTHAM

OR

~~*Upgrading / Downgrading the footpath / bridleway / restricted byway / byway open to all traffic to a
footpath / bridleway / restricted byway / byway open to all traffic (delete as appropriate)-~~
From..... To.....
Parish of..... Parish of.....

OR

~~*Varying the particulars of the footpath / bridleway / restricted byway/byway open to all traffic (delete as
appropriate)~~
From..... To.....
Parish of..... Parish of.....
By amending to.....
.....

(in all cases) and shown on the map annexed hereto.

IMPORTANT: PLEASE READ

Legislation requires the County Council to keep a register of Definitive Map Modification Order ("DMMO") applications, and to make this available for inspection by the public on its website and at its offices. For each application the register must contain, amongst other details, a copy of the Application Form and details of the Applicant's name and address. The County Council will redact the signature of the Applicant on all DMMO documents published on its website. However, should the Applicant believe that the inclusion or retention of their name and address on the register would, or would be likely to, cause substantial unwarranted damage or distress to the Applicant or to another person, and has satisfied the Council that this is the case, the Council will exclude (or remove) their name and address from any documents contained, or to be contained, on the register.

We attach copies of the documentary and / or user evidence in support of this application, as listed below.

Signed.....  Date..... 21.4.17.....




REPORTING EVIDENCE

User Evidence

I enclose ...!D... support of this application.

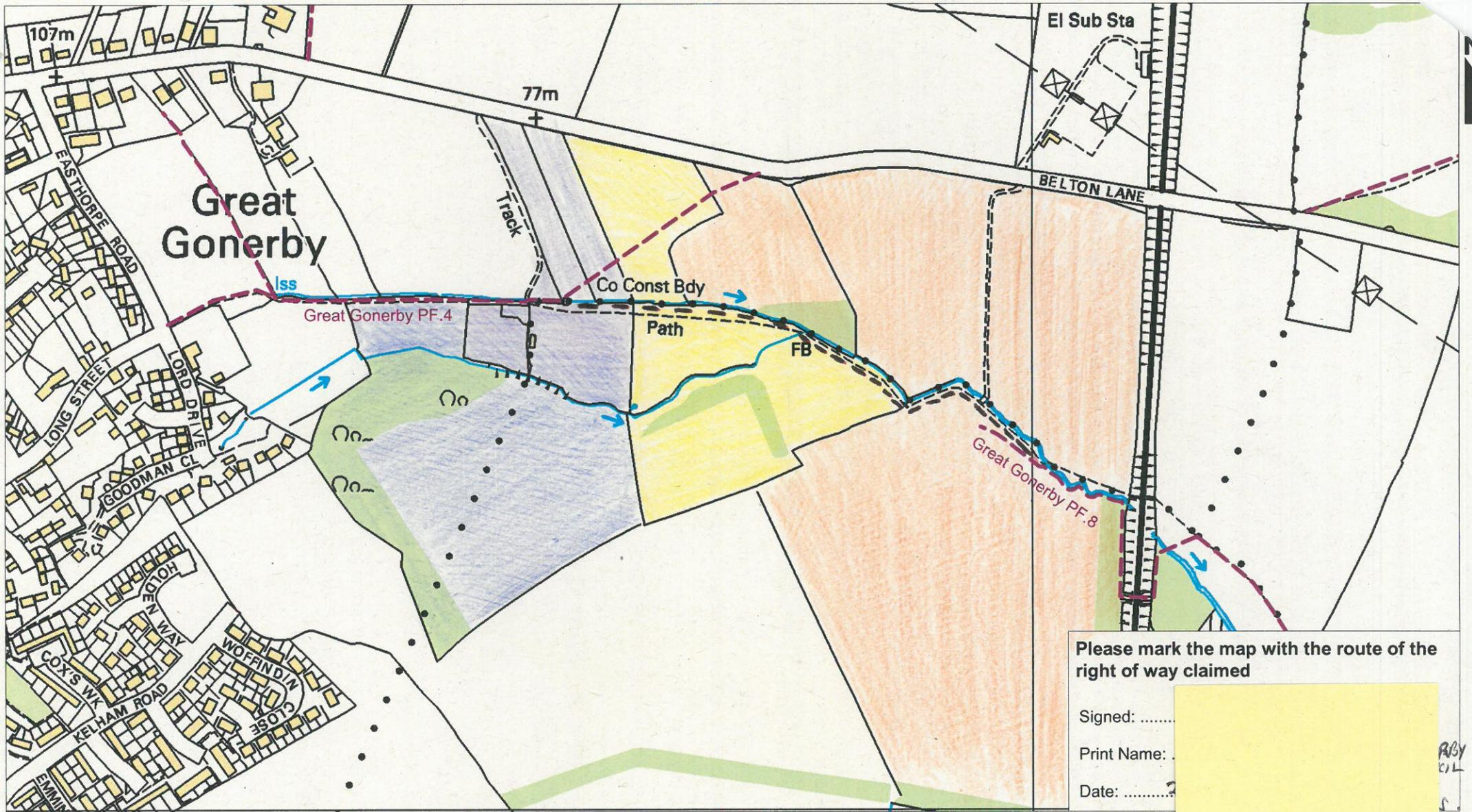
AND / OR (delete as appropriate)

Documentary Evidence (please list below)

| | | | |
|--|---|---|--|
|  |  |  |  |
|--|---|---|--|

DOCUMENTARY EVIDENCE :-

AS SHOWN ON THE ATTACHED PLAN THIS ROUTE HAS BEEN MARKED AS A PATH ON ORDNANCE SURVEY MAPS IN THE PAST. OBVIOUSLY THIS SECTION HAS BEEN MISSED WHEN THE DEFINITIVE MAPS WERE PRODUCED IN THE 1950'S.



Please mark the map with the route of the right of way claimed

Signed:

Print Name:

Date:

- Key:**
- Public Footpath 
 - Public Bridleway 
 - Restricted Byway 
 - Byway (BOAT) 




Application plan

Grantham - Application for the addition of a Public Footpath from Great Gonerby Public Footpath No. 8 to Great Gonerby Public Footpath No. 4

Scale: 1: 5,000

The map is reproduced from Ordnance Survey materials with the permission of Ordnance Survey on behalf of the Controller of Her Majesty's Stationery Office. Crown copyrights. Unauthorised reproduction infringes Crown Copyright and may lead to prosecution or civil proceedings. Lincolnshire County Council 100025370, 2014

Countryside Services
 R A Wills, Executive Director for Environment & Economy
 County Offices, Newland, Lincoln, LN1 1YL.



MISSING LINK