

Parish:Binbrook; Brookenby; Kirmond le Mire; Ludford; North Willingham;
Stainton le Vale; TealbyTitle:Land at Manor Farm, Vale Farm, Bayons Manor Farm, Moor Farm, Mill
Farm, Hall Farm, Orford Priory Farm, Manor Farm and South Farm

Reference number: CA/7/1/199

HIGHWAYS ACT 1980, SECTION 31 (6) – DEPOSITED MAPS, HIGHWAYS STATEMENT AND HIGHWAYS DECLARATIONS

Date of deposit of map 20.03.2003 and highways statement

Depositor's name and
addressMr E Tyson, 14 Bolton Street, Piccadilly, London, W1J 8BF, Managing Director
of Sir Richard Sutton's Settled Estates

of (1) 29.09.2003: Mr E Tyson, 14 Bolton Street, Piccadilly, London, W1J 8BF, Managing Director of Sir Richard Sutton's Settled Estates

Dates of deposit of highways declarations and names and addresses of depositors

Date deposit expires: 28.09.2013

GEOGRAPHIC LOCATION

Grid Reference: TF158944, TF163919, TF167935, TF168909, TF172949, TF179948, TF179948, TF179948, TF180908, TF184933, TF190948, TF191914, TF191951

- Address and postcode of buildings on the deposited land Stainton Hall, Stainton le Vale, LN8 6HP; 1 Ivy Farm Cottages, Kirmond le Mire, LN8 6HZ; 2 Ivy Farm Cottages, Kirmond le Mire, LN8 6HZ; Manor Farm, Kirmond le Mire, LN8 6HZ; Ivy House, Kirmond le Mire, LN8 6HZ; Manor Farm, Kirmond le Mire, LN8 6HZ; The Manna House, Kirmond le Mire, LN8 6HZ; Priory Farm, Stainton le Vale, LN8 6HW, Manor Farm, Stainton le Vale, LN8 6HP; Hall, Stainton le Vale, LN8 6HP; South Farm, Stainton le Vale, LN8 6HP; School House, Stainton le Vale, LN8 6HP; Workshop, Stainton le Vale, LN8 6HP; School House, Stainton le Vale, LN8 6HP; Vale Farm, Caistor Lane, Tealby, LN8 3XN; Canellun, Tealby, LN8 3XN; Bayons Park, Tealby, LN8 3YF; Bayons Lodge, Tealby, LN8 3XT; Top Lodge, Tealby, LN8 3XT; Manor Farm, Tealby, LN8 3XT; Moor Farm, Ludford, LN8 6AA
- District East Lindsey, West Lindsey

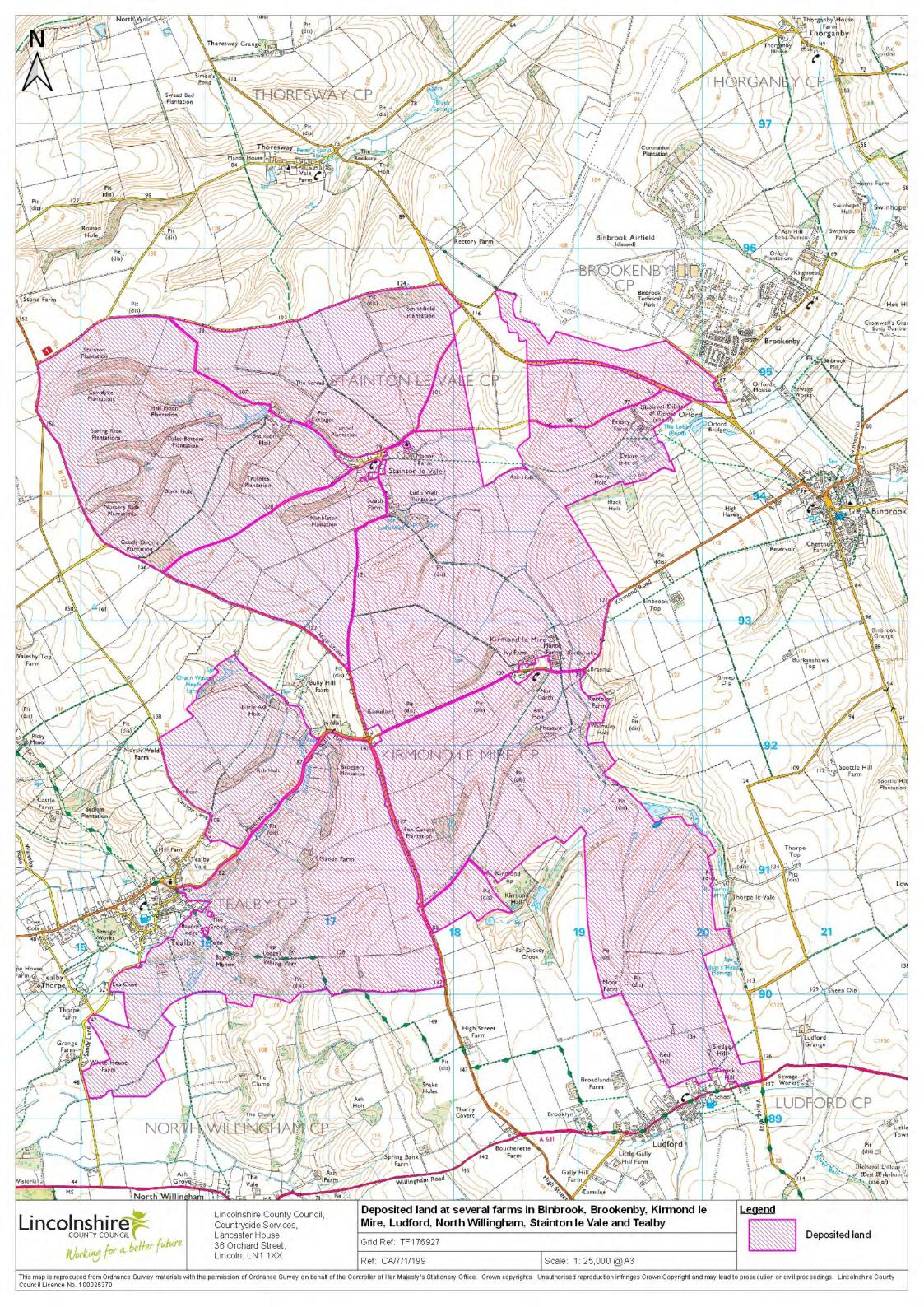
Nearest city or town Louth, Market Rasen

ENQUIRIES ABOUT THE REGISTER OR DEPOSITS

Enquiries concerning the register or the deposits lodged with the County Council should be made to the Definitive Map Officer at Lincolnshire County Council's Countryside Services Section by email to countryside_access@lincolnshire.gov.uk or by telephone on 01522 782070.

INFORMATION ABOUT THE REGISTER OF DEPOSITS

The County Council is required by law to keep and maintain a register of highways statements and highways declarations deposited under section 31 (6) of the Highways Act 1980 and landowner statements deposited under section 15A (1) of the Commons Act 2006. The register is available for public inspection on its website and in a paper copy format, together with copies of the deposited documents. Details, including names, addresses and the location of land relating to an application, which may be considered to be personal information, will therefore be in the public domain. This requirement overrides any entitlement a depositor and landowner may otherwise have under the Data Protection Act 1998 to prevent the publication of such information.



DEPOSIT OF STATEMENT AND MAP

SECTION 31(6) HIGHWAYS ACT 1980

- TO: Lincolnshire County Council, Highways and Planning Directorate, 4th Floor, City Hall, Beaumont Fee, LINCOLN, LN1 1DN
 - 1. We are and have been since 1982 the owner within the meaning of the above section of the land known as Manor Farm in the Parish Kirmond-le-Mire. Vale Farm and Bayons Manor Farm in the Parish of Tealby, Moor Farm and Mill Farm in the Parish of Ludford, Hall Farm, Orford Priory Farm, Manor Farm and South Farm in the Parish of Stainton-le-Vale more particularly delineated on the map accompanying this statement and thereon edged red.
 - 2. The aforementioned land lies in the Parishes of Binbrook. Kirmond le Mire, Ludford, Stainton le Vale and Tealby.
 - 3. The ways coloured green on the said map have been dedicated as bridleways.
 - 4. The ways coloured purple on the said map have been dedicated as footpaths.
 - 5. No other ways over the land have been dedicated as highways.
 - 6. The deposit shall comprise this statement and accompanying map.

Signed:

Name:

Evan John Tyson (Managing Director, Sir Richard Sutton's Settled Estates)

Address: 14 Bolton Street, Piccadilly, London, W1J 8BF

Date:

12th March 2003

Signed (witness):

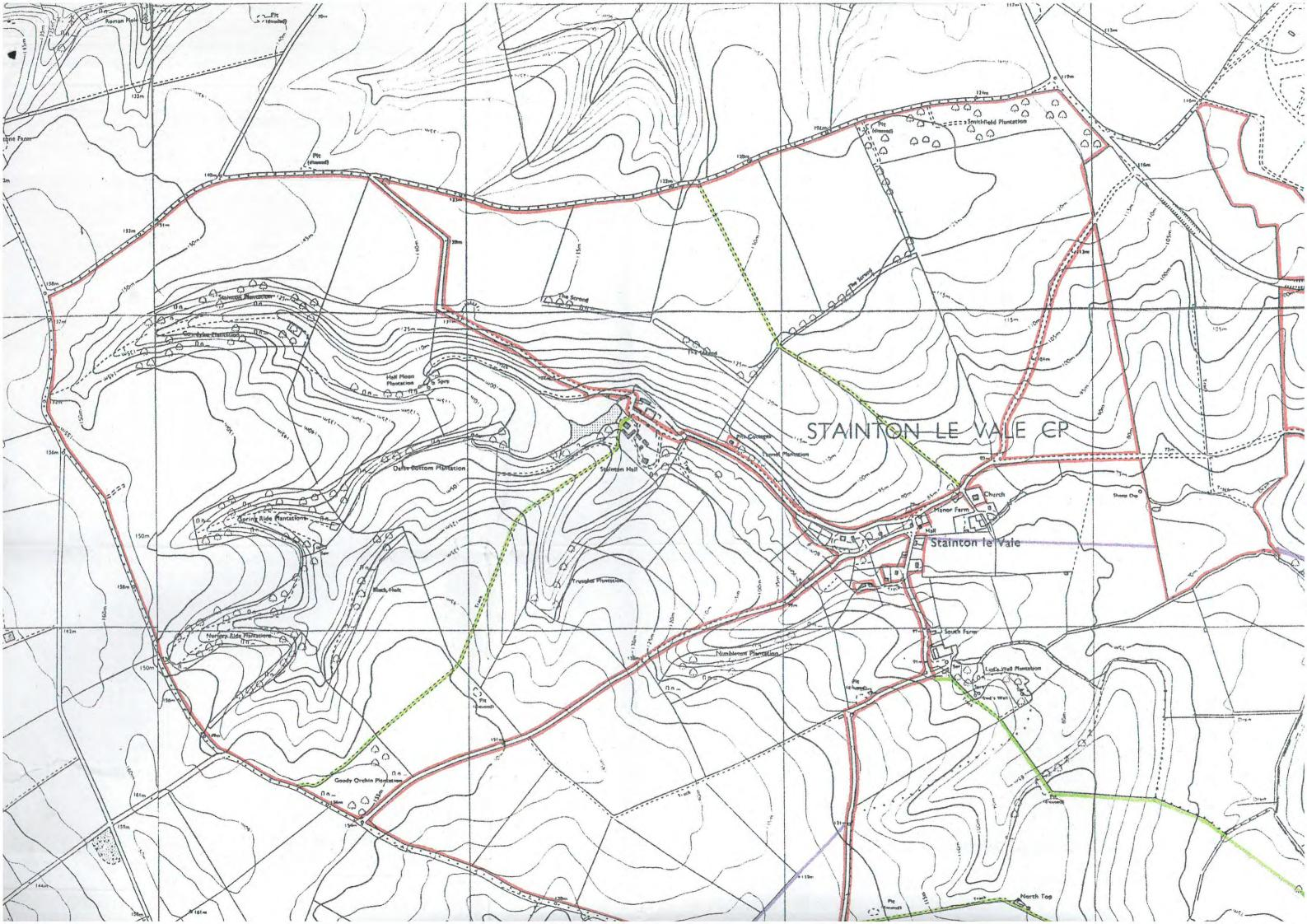
Name (of witness):

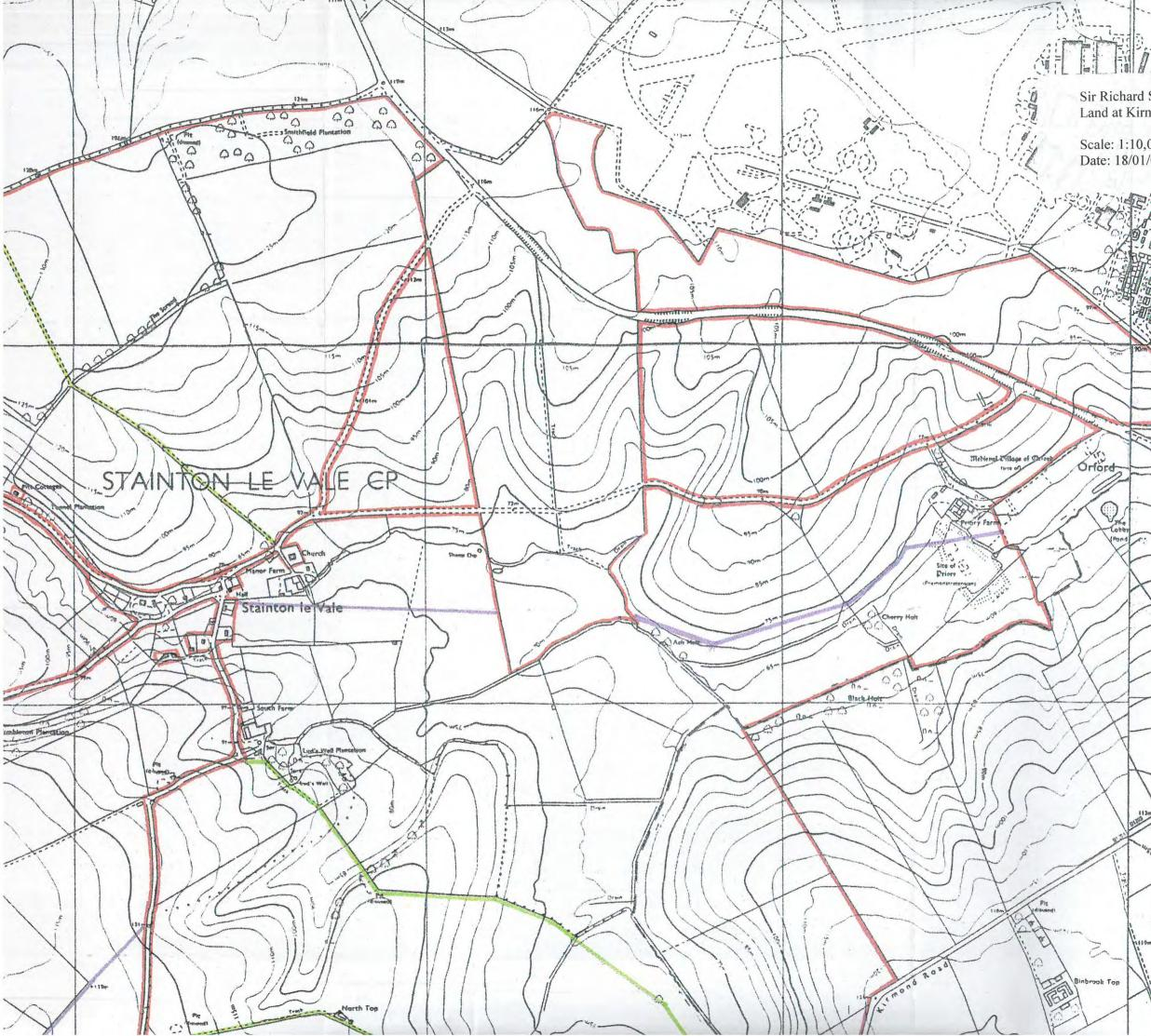
Address (of witness): 14 Bolton Street London WIJ 8BF 3 dictor

Nicholas J.C. Pollorle

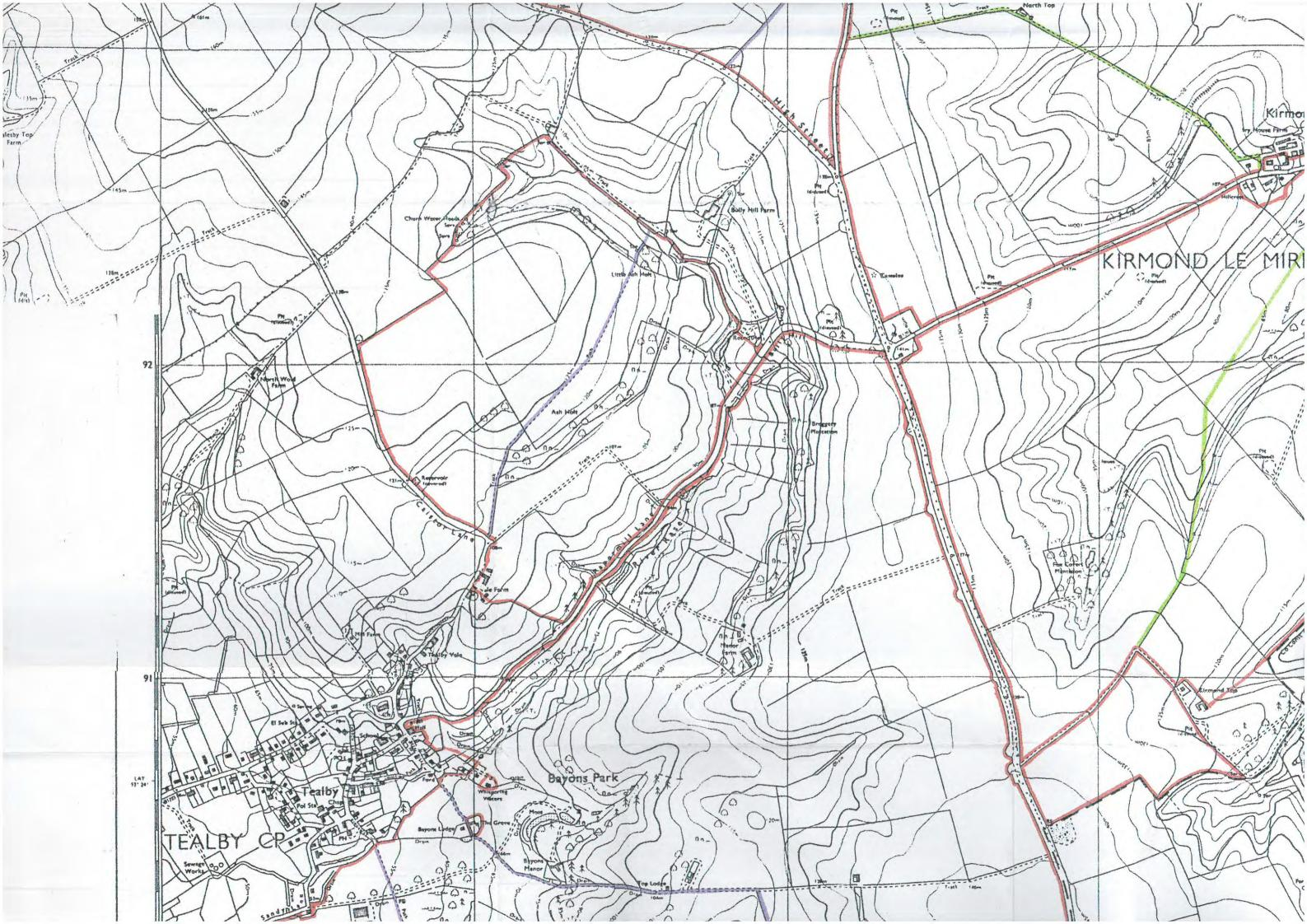
Occupation:

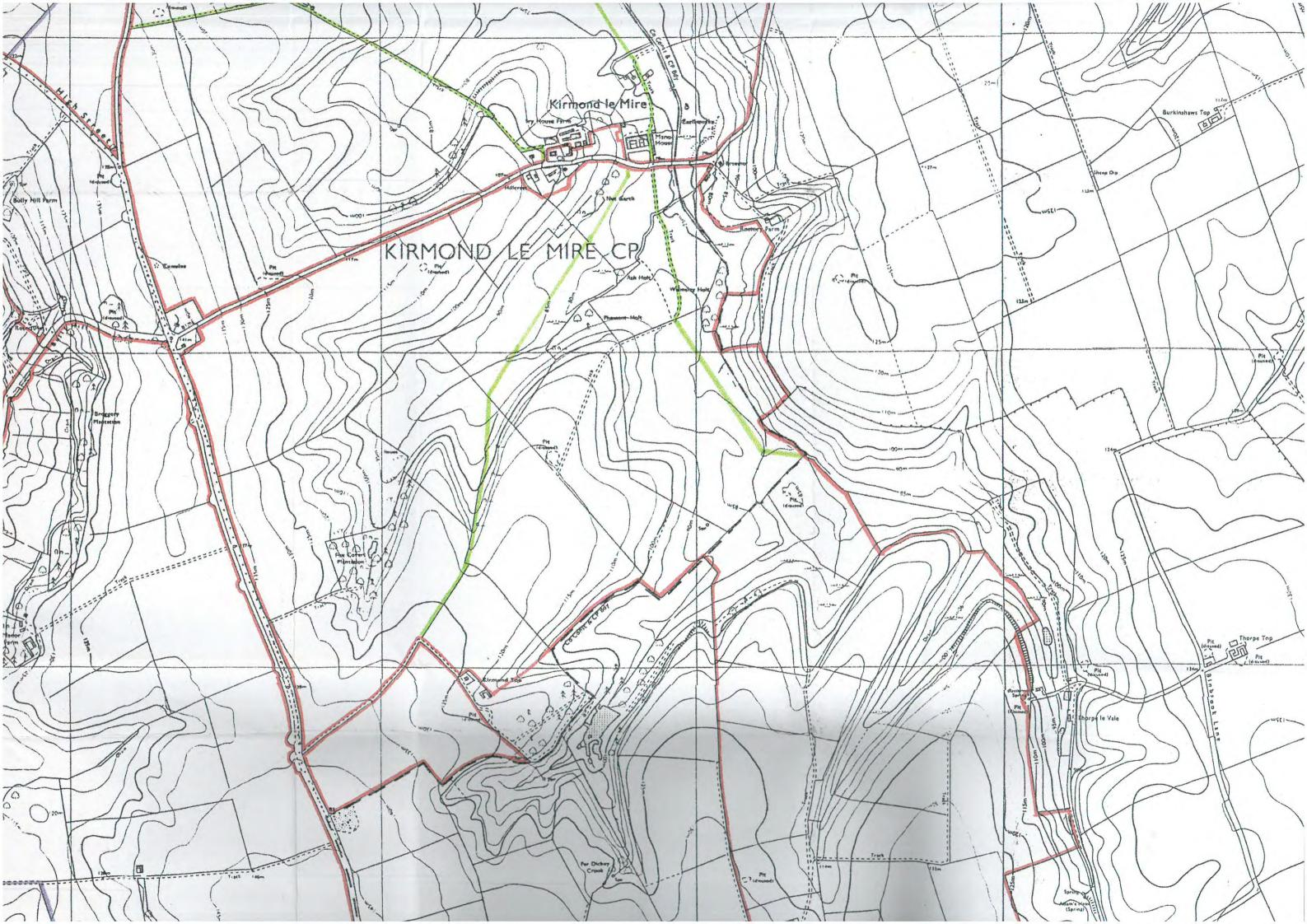


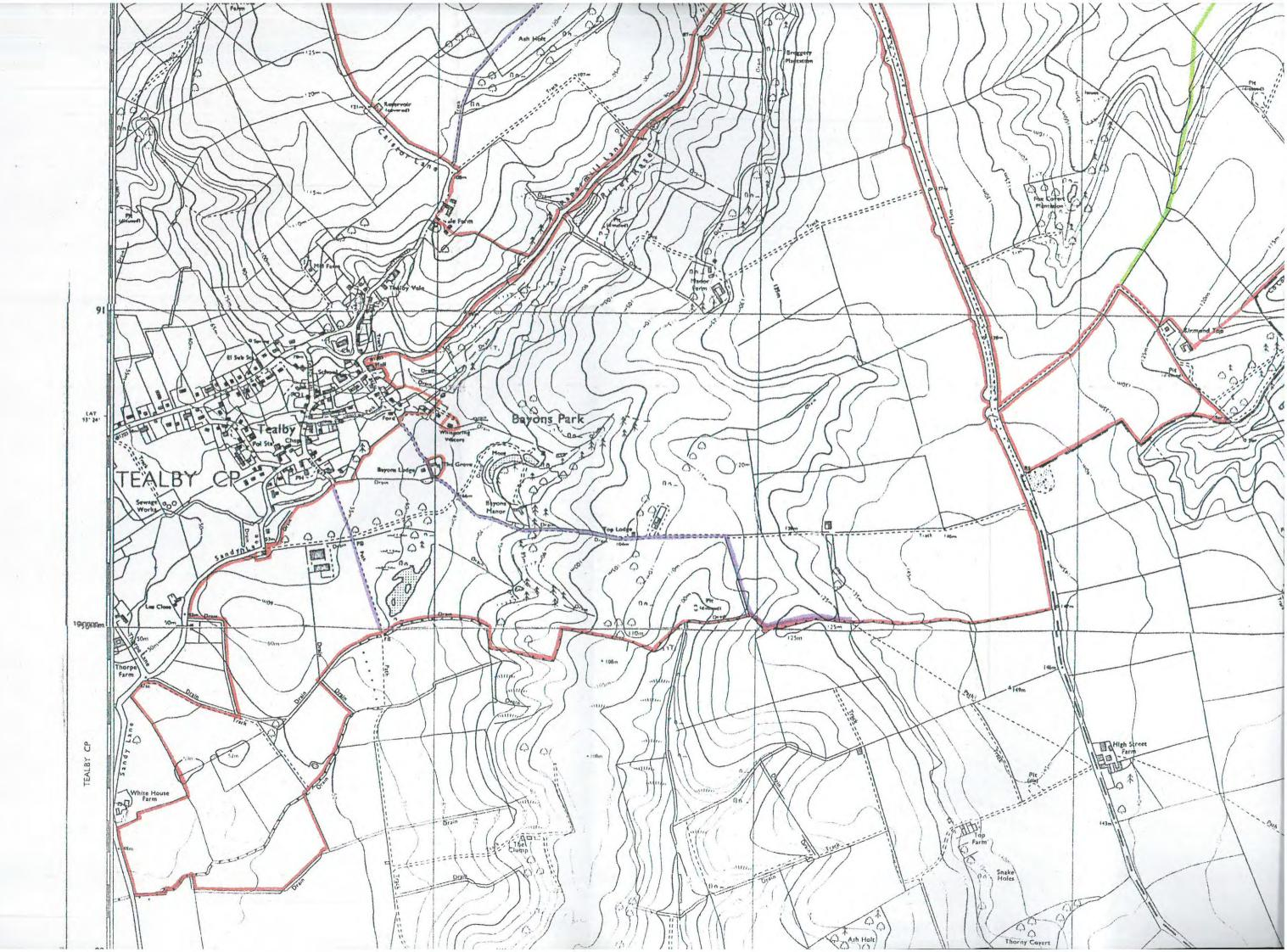


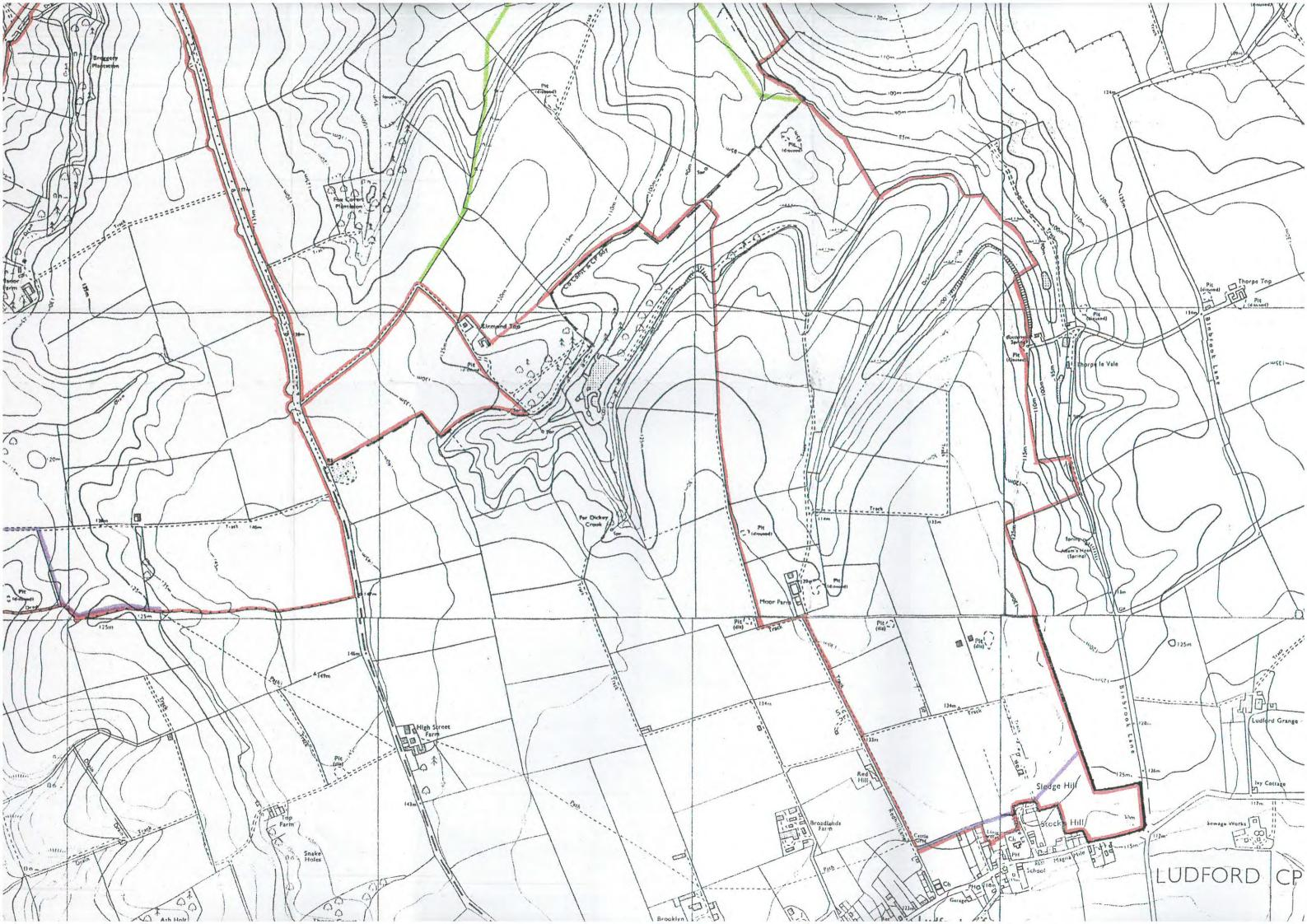


THE DOT THE Playing field 0 Sir Richard Sutton's Settled Estates Land at Kirmond-le-Mire Scale: 1:10,000 Date: 18/01/02 Stropp 13 Bim "CAD 17/13 asimus) Orford Bridge 0 3. Rathkil 24040 d 99990 E Con EX-Seedley D States and 113 Reservo VA









STATUTORY DECLARATION

SECTION 31 (6) OF THE HIGHWAYS ACT 1980

I EVAN JOHN TYSON of 14 Bolton Street London W1J 8BF DO SOLEMNLY AND SINCERELY DECLARE as follows:

- 1. I am and have been since 16th June 1987 a director of Sir Richard Sutton's Settled Estates ("the Company") which is and has been since 1982 the owner of the land known as Manor Farm in the Parish of Kirmond-le-Mire, Vale Farm and Bayons Manor Farm in the Parish of Tealby, Moor Farm and Mill Farm in the Parish of Ludford, Hall Farm, Orford Priory Farm, Manor Farm and South Farm in the Parish of Stainton-le-Vale more particularly delineated on the map accompanying this declaration and thereon edged red.
- 2. On 18th March 2003 the Company deposited with Lincolnshire County Council, being the appropriate Council, a statement accompanied by a map delineating the Company's property by red edging which stated that the ways coloured green on the said map and on the map accompanying this declaration had been dedicated as bridleways, the ways coloured purple on the said map and on the map accompanying this declaration had been dedicated as footpaths and that no other ways had been dedicated as highways over its property.
- 3. No additional ways have been dedicated over the land edged red on the map accompanying this declaration since the statement dated 18th March 2003 referred to in paragraph 2 above and at the present time the Company has no intention of dedicating any more public rights of way over its property.

AND I MAKE this solemn declaration on the 28TH AUGUST 2003 conscientiously believing it to be true and by virtue of the Statutory Declarations Act 1835.

Declared at

ARNOLD FOOKS CHADWICK 15 BOLFON STRICT LONDON WEI BAR THE 020 7499 3007 Fezz 020 7499 3863

Timoly O'allylu

Before me

(Commissioner for Waths/Justice of the Peace/Solicitor)

Manor Farm Kirmond-le-Mire Vale Farm and Bayons Manor Farm, Tealby Moor Farm and Mill Farm Ludford Hall Farm, Orford Priory Farm, Manor Farm and South Farm, Stainton-le-Vale

STATUTORY DECLARATION

of

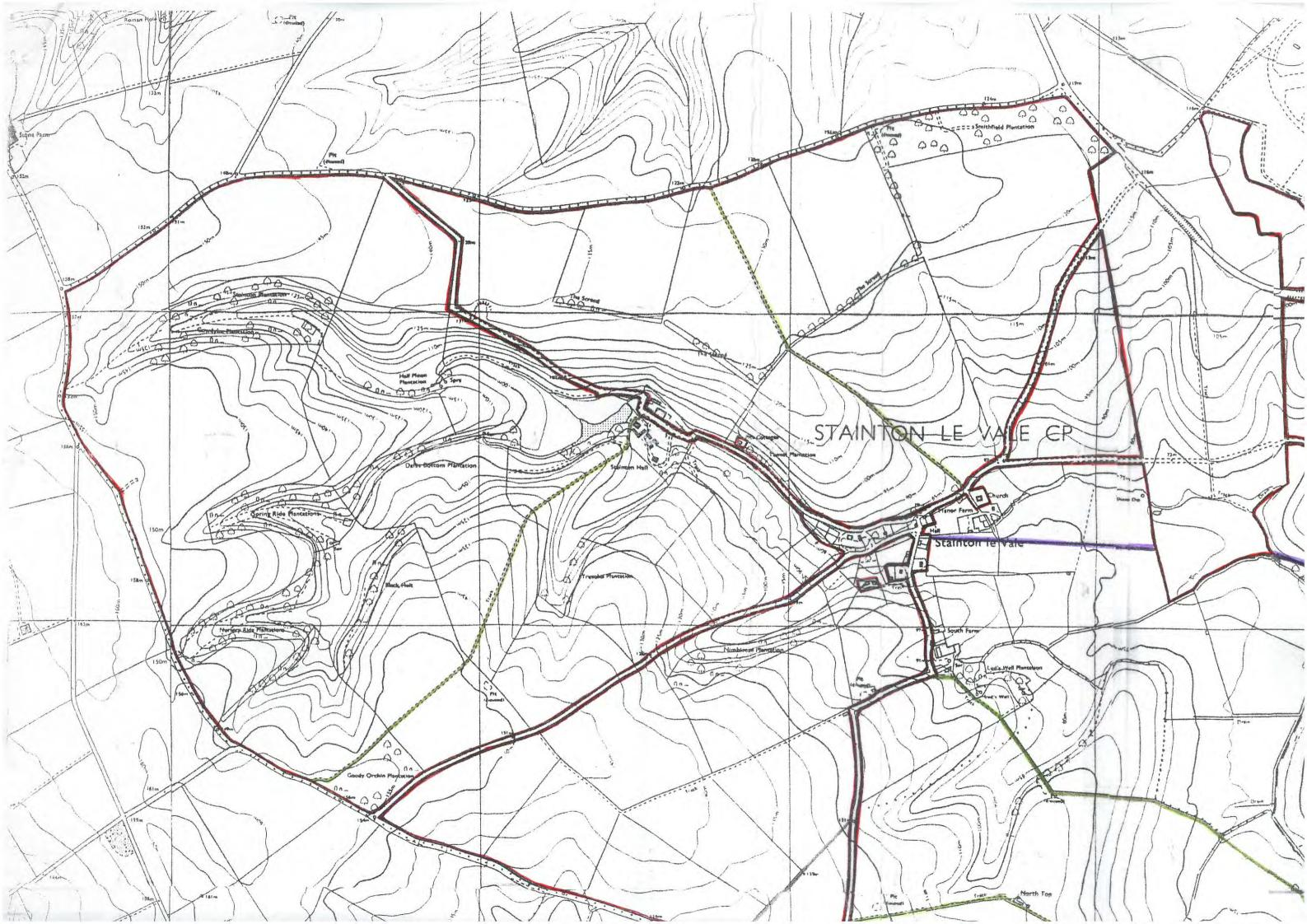
EVAN JOHN TYSON

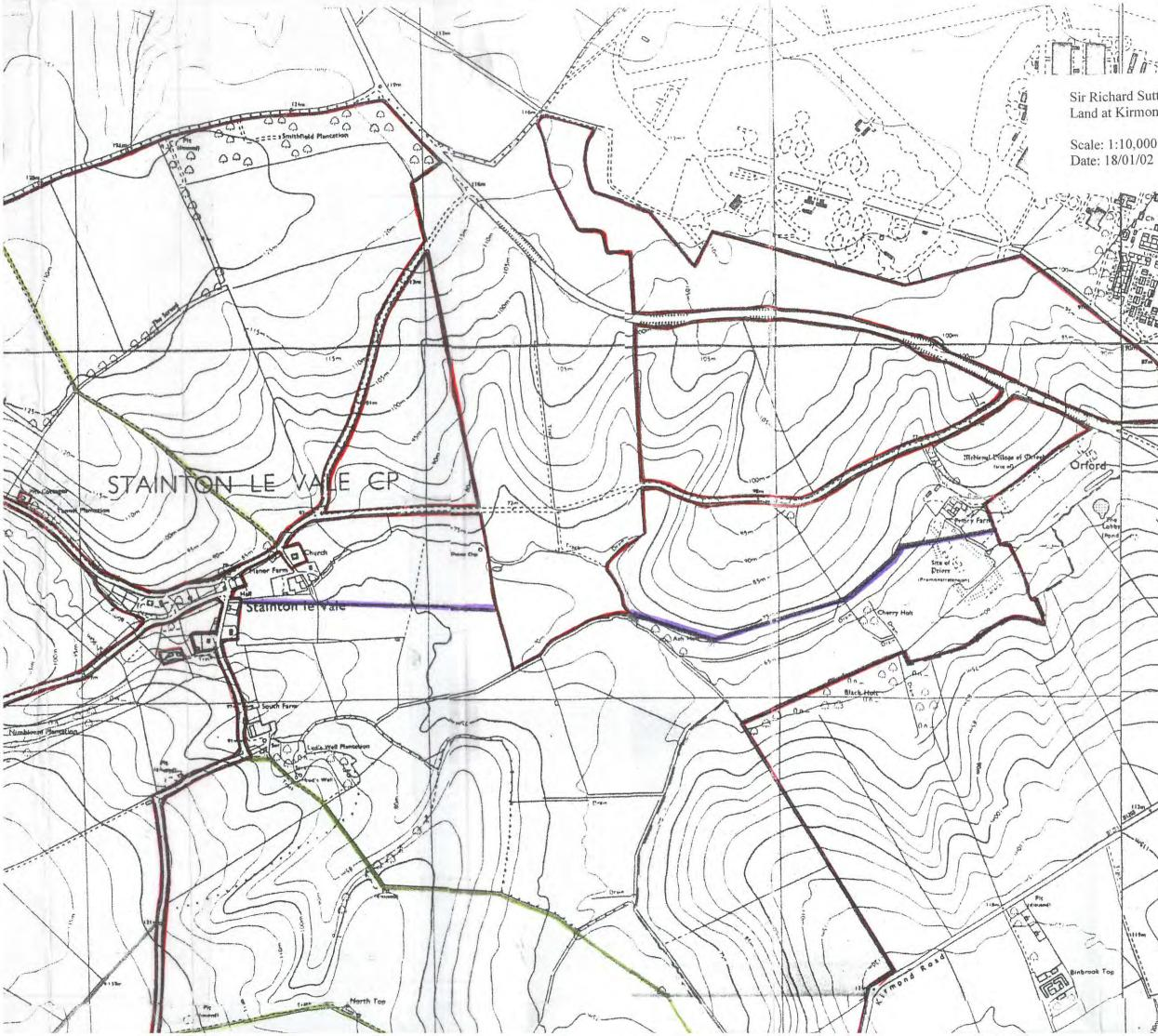
This is the map referred to in paragraph 1 of the Statutory Declaration of Evan John Tyson dated 28 m AVGNST 2003.



3.5

Tinoty O'lllafter.





Fill Fill Por Sir Richard Sutton's Settled Estates Land at Kirmond-le-Mire State Bar 田自山 8. Works 5 " Orlord 0 alm 10 Lachkil The Ho Saedley D Bungalow And The state Reservor TOY!

